

ADVANCED SUBSIDIARY GCE GEOGRAPHY

F761/I

Managing Physical Environments

INSERT

Friday 14 January 2011 Morning

Duration: 1 hour 30 minutes




INFORMATION FOR CANDIDATES

This document consists of 8 pages. Any blank pages are indicated.

INSTRUCTION TO EXAMS OFFICER/INVIGILATOR

Do not send this insert for marking; it should be retained in the centre or destroyed.

Fig. 1 The East Lyn River, Devon






Fig. 2 Coastline near Lynmouth, Devon

Approx 1500km

Fig. 3 Annual days of melt on the Greenland ice sheet 1979 and 2007

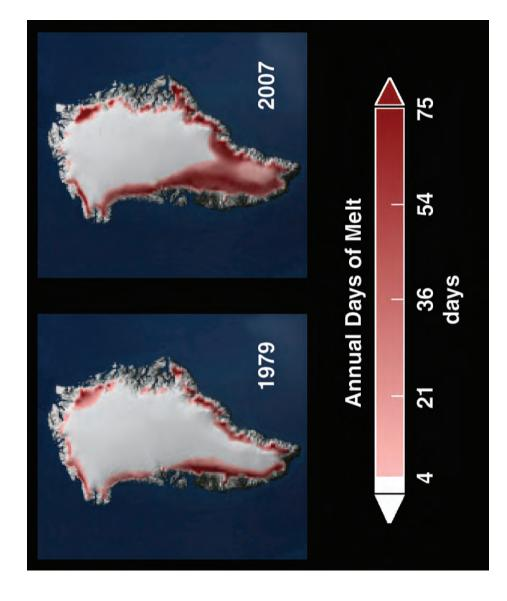
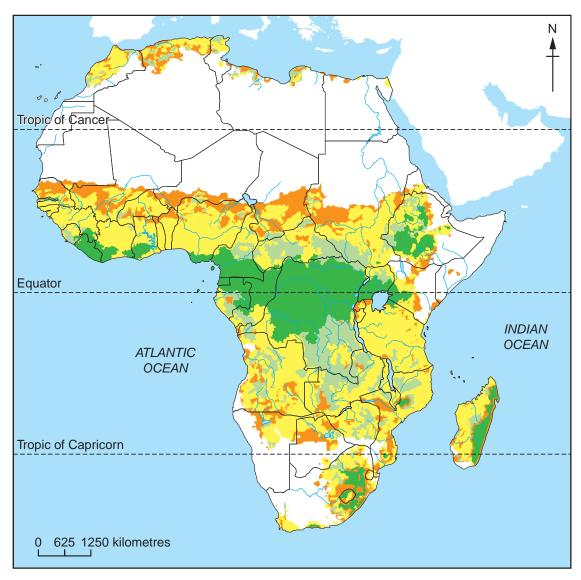
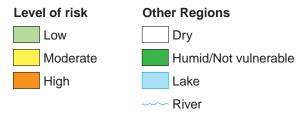


Fig. 4 Areas of Africa at risk of desertification



Key:



6

BLANK PAGE

7

BLANK PAGE



Copyright Information

OCR is committed to seeking permission to reproduce all third-party content that it uses in its assessment materials. OCR has attempted to identify and contact all copyright holders whose work is used in this paper. To avoid the issue of disclosure of answer-related information to candidates, all copyright acknowledgements are reproduced in the OCR Copyright Acknowledgements Booklet. This is produced for each series of examinations and is freely available to download from our public website (www.ocr.org.uk) after the live examination series.

If OCR has unwittingly failed to correctly acknowledge or clear any third-party content in this assessment material, OCR will be happy to correct its mistake at the earliest possible opportunity.

For queries or further information please contact the Copyright Team, First Floor, 9 Hills Road, Cambridge CB2 1GE.

OCR is part of the Cambridge Assessment Group; Cambridge Assessment is the brand name of University of Cambridge Local Examinations Syndicate (UCLES), which is itself a department of the University of Cambridge.